
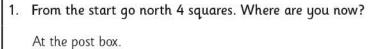
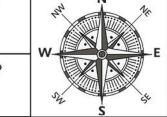
*

Compass Directions - Answers







- From there, go north east 1 square. Where are you now?At the hospital.
- 3. From there, go south 2 squares. Where are you now?


 At the airport.
- 4. From there, go west 4 squares. Where are you now?

 At the fire station.
- 5. From there, go south east 2 squares. Where are you now?
 At the police station.
- Start at the school. How do you get to the fair?
 square south west.
- $\label{eq:continuous} \textbf{7.} \quad \text{Direct someone from the fair to the hospital.}$
 - 4 squares north east.
- Write directions from somewhere on the map to another place.
 Each child's answer will differ.





Compass Directions - Answers

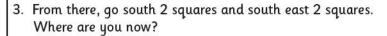


From the start go north 4 squares and west 2 squares.
 Where are you now?

At the taxi rank.

2. From there, go north east 1 square and east 2 squares. Where are you now?

At the hospital.



At the beach.

4. From there, go west 4 squares and south 1 square. Where are you now?

At the dentist.

5. From there, go north west 1 square and west 1 square. Where are you now?

At the fair.

6. Start at the supermarket. How do you get to the church?

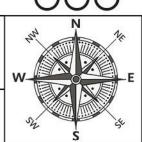
5 squares north west.

7. Direct someone from the pool to the park.

3 squares north west.

8. Write directions from somewhere on the map to another place.

Each child's answer will differ.







Compass Directions - Answers



		bakery			mosque	
church		park		hospital		
	taxi rank		post box			cafe
fire station		toy shop		airport		
	school		vets 🕰		pool	
ija, v		police station				beach
bus stop		dentist	START		supermarket	

Start to the dentist: 1 square west.

Dentist to the cafe: 4 squares north east.

Cafe to the mosque: 1 square north west, 1 square north.

Mosque to the post box: 2 squares south west.

Post box to the park: 1 square north west.

Park to the toy shop: 2 squares south.

Toy shop to the airport: 2 squares east.

Airport to the beach: 2 squares south east.

Beach to the start: 1 square south west, 2 squares west.



Draw diagrams to show how you can found out the answers to these questions:



1. Swindon is west of London. Portsmouth is south of Swindon. What direction is Portsmouth from London?

South

2. Lincoln is east of Chester. Blackpool is north of Chester. What direction is Blackpool from Lincoln?

North west

3. Sheffield is south of Leeds. Harrogate is north of Sheffield. What direction is Harrogate from Leeds?

North

4. Cardiff is west of London. London is east of Bristol. What direction is Cardiff from Bristol?

West

5. Leeds is south of Newcastle. Hull is east of Leeds. What direction is Hull from Newcastle?

South east

